Refraction Seismics -Applications and Case Studies

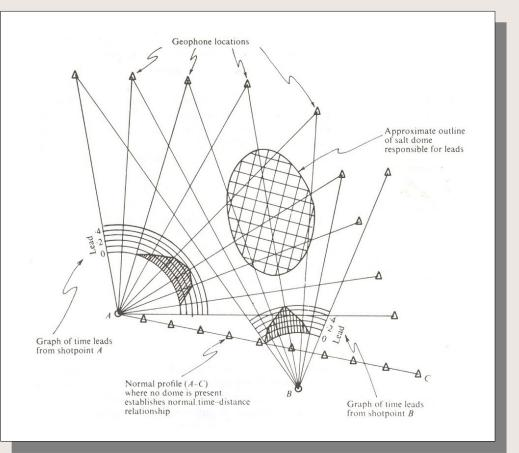
- Location of a salt dome;
- Permitting a wast disposal site (Lankston, 1990);
- Study of rock rippability.

<u>Reading:</u>

> Reynolds, Section 5.5

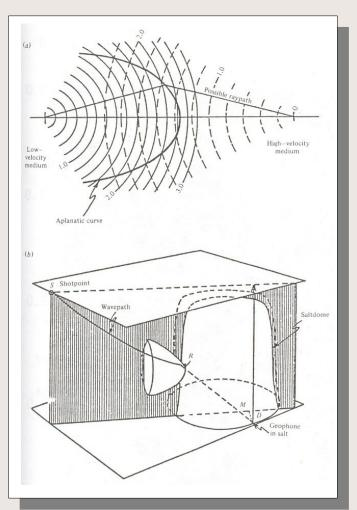
Locating salt domes

- Salt has a very high velocity (~5 km/s) compared to the surrounding sediments (~3-4 km/s)
 - Therefore, it can be identified by *travel-time* advances (called '*leads'*) for rays propagating through it;
 - Performed in *broadside* shooting.
 - Not for accurate delineation of salt dome edges.

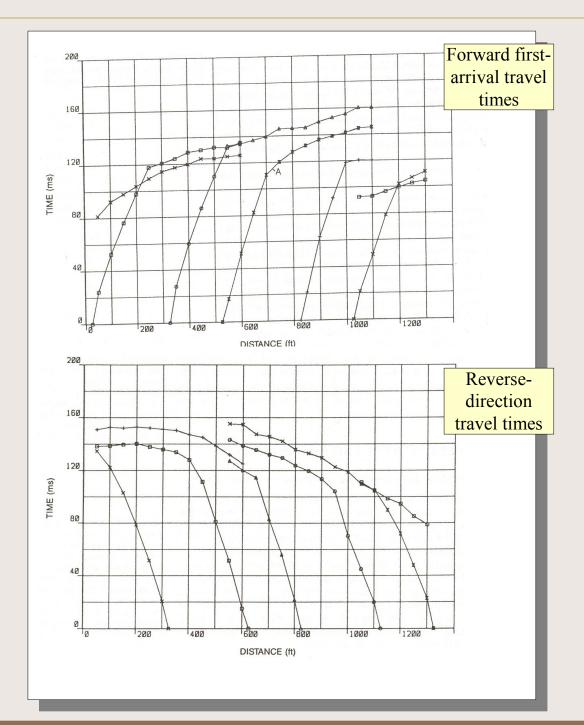


GEOL 335.3 Delineating edges of salt domes "salt proximity study"

- By placing a geophone in a borehole within the salt dome, its edges can be delineated by firing around it and measuring the first-arrival travel times through it (Gardner, 1949)
 - This method is a predecessor of today's travel-time tomography.

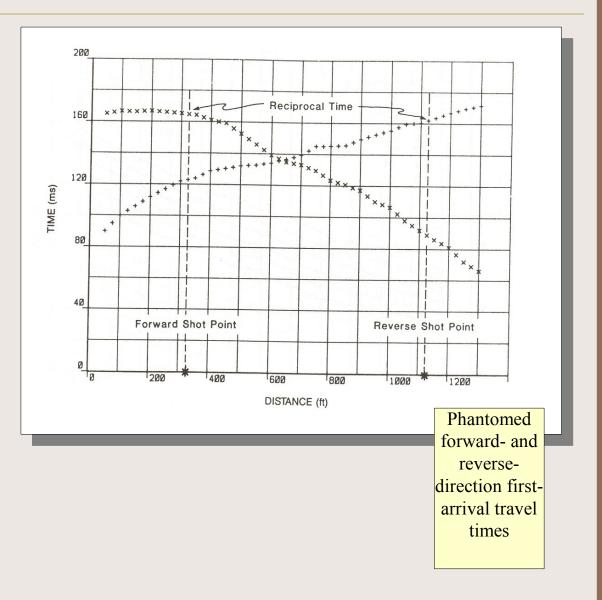


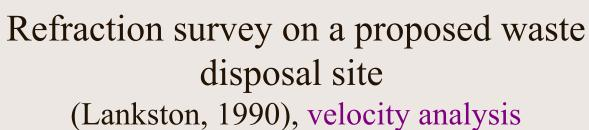
GEOL 335.3 Refraction survey on a proposed waste disposal site (Lankston, 1990), recorded travel times

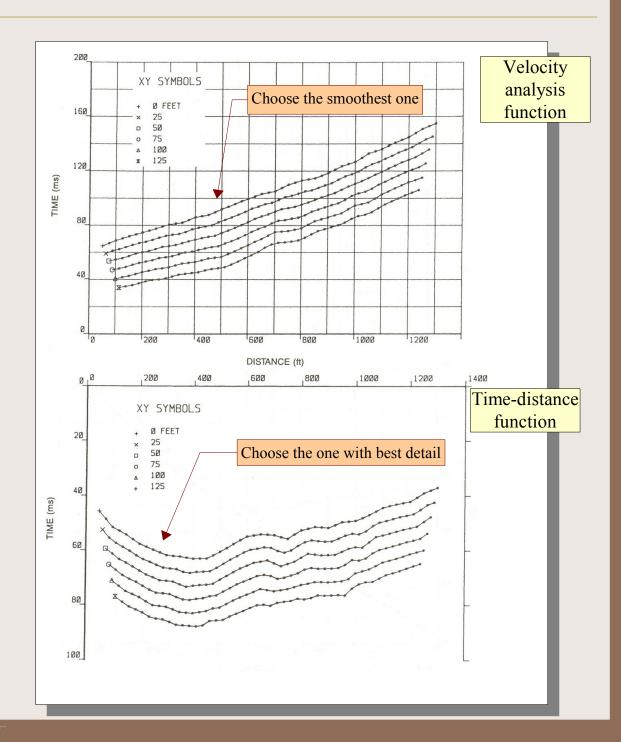




GEOL 335.3 Refraction survey on a proposed waste disposal site (Lankston, 1990)

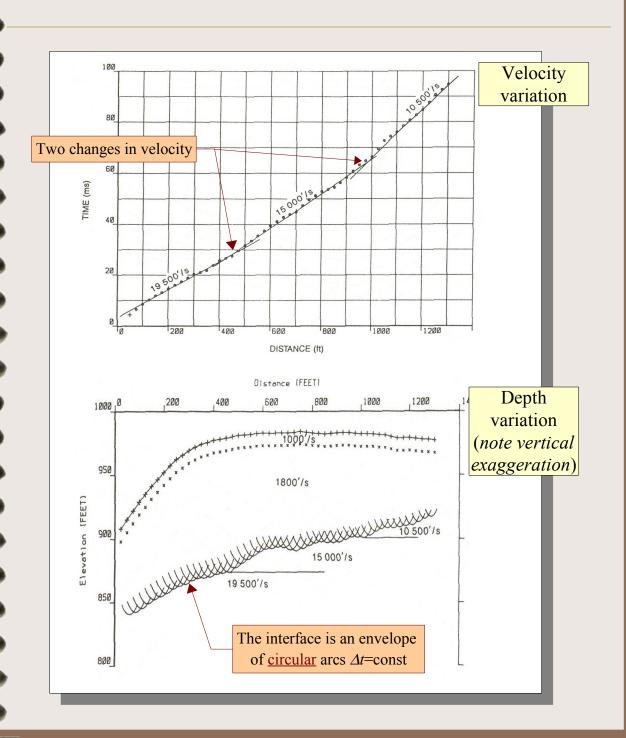






GEOL 335.3


Refraction survey over a proposed waste disposal site (Lankston, 1990), results



GEOL 335.3

Rock Rippability

5



Caterpillar Tractor Company