Seismology as part of

Pure and Applied Geophysics

- Use of elastic waves for learning the structure of the Earth and other planetary bodies
- Involves determination of various properties of the Earth via the application of physical theories and experimental techniques
- Consists of:
 - Measurements ('data acquisition')
 - Data processing
 - Interpretation in terms of models and geological concepts:
 - Forward modelling given a cause (plus a theory!), determine the effect
 - Inverse modelling Given an observation (plus, maybe several theories!), determine the cause

Reading:

- > Reynolds, Chapter 1
- > Shearer, Chapter 1
- > Telford et al., Chapter 1

Motivation for studying seismology

- By far the best-resolution non-invasive subsurface imaging method
 - Key tool in oil/gas exploration
 - Shallow and environmental imaging
- Understanding and mitigation of natural hazards
 - Mining
 - Earthquakes
 - Tsunamis
 - Nuclear explosion tests
- Key source of knowledge about the structure of the Earth at all scales

GEOL 335.3

Seismic Hazards



Fence offset by the San Francisco 1906 earthquake



Normal faults pulling crust apart (Iceland)

Earth is a complex body (and so are the observations)

- Different geologic conditions yield similar distributions of physical properties.
- Observations are mostly limited to the surface.
- Therefore, uncertainties in interpretation are common.
- Solution integrated interpretation using multiple methods to remove ambiguity.

- Rely on *contrasts in physical properties* associated with rock or mineral bodies:
 - Look for 'anomalies' (departures from some 'regular behaviour').
- Geophysicist needs specialized methods and tools to solve different problems:
 - *i.e.*, different methods measure different properties;
 - The results are combined during interpretation.

Geophysical Tools Available 'Passive' and 'Active'

Method	Property	Value Measured
Gravity	Density	Spatial variations in natural gravity field
Magnetic	Magnetic susceptibility	Spatial variations in natural magnetic field
Radioactive	Abundance of radionucleides	Gamma radiation
Heat flow	Thermal conductivity, radioactive heat production	Heat flow
Electrical	Electrical conductivity	Apparent resistivity
Telluric current	Electrical conductivity	relative apparent resistivity
Spontaneous polarization	Oxidation potential, ion concentrations	Natural electrochemical potentials
Induced polarization	Electronic conductivity	Polarization voltages
Electromagnetic	Electrical conductivity+ magnetic susceptibility	Alternating electromagnetic field, phase and intensity
Seismic	Natural ground motion, velocity, heterogeneities	Ambient seismic noise, travel times, polarization
	Velocity, impedance contrasts	Seismic travel times, amplitudes, reflection patterns
Remote sensing	Natural radiation	Refraction intensity
	Reflectivity (albedo)	Reflected radiation
Borehole	Natural radioactivity	Natural voltages, natural gamma radiation
	Electrical conductivity, seismic velocity, nuclear reactions	Apparent resistivity, travel times, amplitudes, induced and back-scattered radiation

• 'Active' methods (involving an artificial disturbance, "controlled-source") are highlighted in yellow

- Geodesy (shape of the Earth) and gravity measurements
 - Initial, reconnaissance work;
 - Shape of the Earth;
 - Plate motion;
 - Basin shapes and extents;
 - Structural trends, fault locations;
 - Location of local changes (anomalies) suggesting economic ore deposits.

Magnetic methods

- Plate motions;
- Limits of basins;
- Depth to basement;
- Basement lineations;
- Ores associated with magnetic minerals.

- Seismology
 - Highest-resolution;
 - Earthquakes;
 - Whole-Earth oscillations;
 - Surface waves;
 - Study of the interior of the Earth
 - > From as shallow as 1 m to as deep as 6400 km.
 - Refraction seismics
 - > Detect high-velocity formations;
 - > Depth to beds, velocities and gradients.
 - Reflection seismics
 - > Types of structures;
 - Maps structures in 2D and 3D;
 - » Spatial relationships of various features:
 - Geological history, unconformities;
 - > Depositional environments.
 - Sediment velocities;
 - > Oil field monitoring and development.





Radiometric methods

- Location of radioactive materials;
- Rock type distribution;
- Age of rocks.

Electrical Methods

- Variation of resistivity (conductivity) with depth;
- Location of conductive/resistive mineral deposits.

Borehole Logging

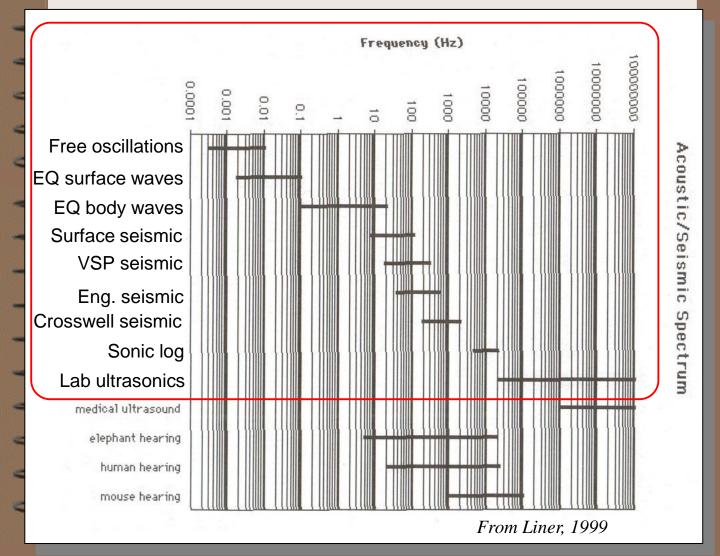
- Most detailed in vertical dimension;
- Nature of sedimentary rocks;
- Reservoir rock properties;
- Location of minerals.
- Lab methods
 - Physical properties;
 - Calibration of field results.

Acoustic/Seismic Spectrum

• Seismology is based on using waves

With waves, the key issues are *signal penetration* and *resolution*:

- <u>Resolution</u> (the amount of resolvable detail) is typically proportional to frequency;
- Signal <u>penetration</u> decreases with increasing frequency



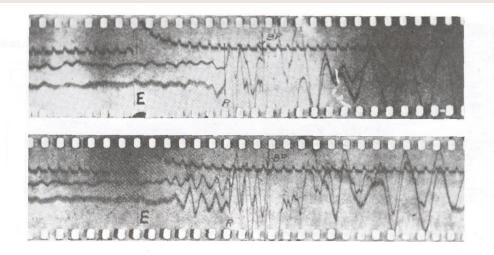
Brief History of Exploration Geophysics (Oil/Gas)

Pre-Digital Computer (before 1960)

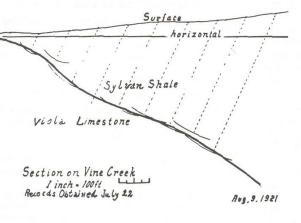
- 1899-1907: Theory of seismic reflection and refraction (Knott, Wiechert, Zoeppritz);
- 1906: Golitzine invented electromechanical seismograph;
- 1915: successful gravity survey by Eõstvõs (Hungary) to delineate an oilfield in Czechoslovakia;
- 1917: Schweider used gravity to detail a known salt dome in Germany; later confirmed by drilling;
- ◆ 1920: Discovery of Nash Salt dome in Texas (De Goyer);
- 1914-1918: World War I. Developed seismic-based techniques to locate heavy enemy artillery (Mintrop);
- 1918-1920: Mintrop and Karcher (U.S.) pioneered seismic techniques for salt dome exploration;
- 1930: Society of Exploration Geophysicists founded. 'Geophysics'.
- 1953: Magnetic tape became commercially available. Birth of playback processing.
- ◆ 1953: Vibroseis method developed (Conoco) but not applied extensively until ~1970's.
- 1956: The Common-Midpoint (CMP) method patented.

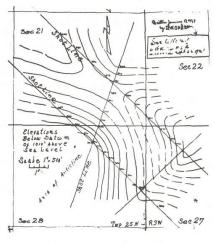
First seismic records

Reflection (1921, Karcher et al., Oklahoma City)



(q)





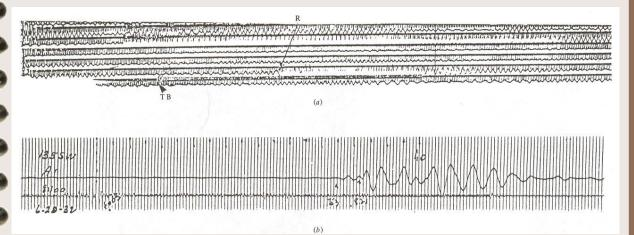
(b)

From Schriver, 1952

(c)

First seismic records

Refraction (1924-25, 1932, Marland Oil, Texas)



From Scheriff and Geldart, 1995

Brief History of Exploration Geophysics (Oil/Gas)

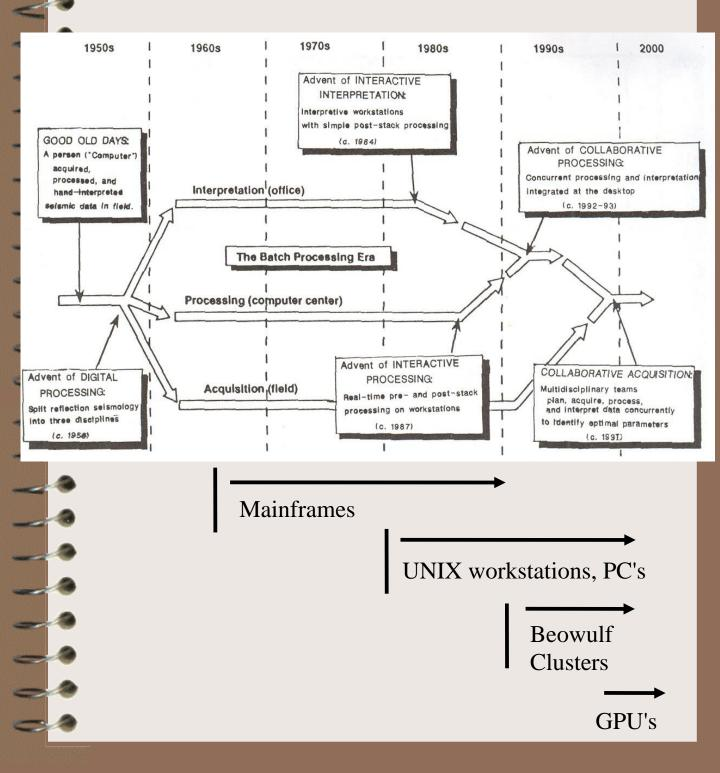
Digital Computer Era (after 1960):

- Birth of modern Data Processing industry;
- Affected every field and method in geophysics
 - Computer to a geophysicist is like microscope to biologist, or telescope for astronomer
- ✤ 2-D, 3-D, 4-D (time-lapse) seismic;
- mid-70's: production-related seismics;
- PC clusters
 - Several 1000's of computers working on one task

2000's:

- 10's of thousands of *solid-state* recording channels on the ground;
- Routine 3-component recording;
- Graphics Processing Units
 - 100's of processors on a single graphics board at about \$200 cost
 - These boards are geared for signal filtering which is commonly used in seismology

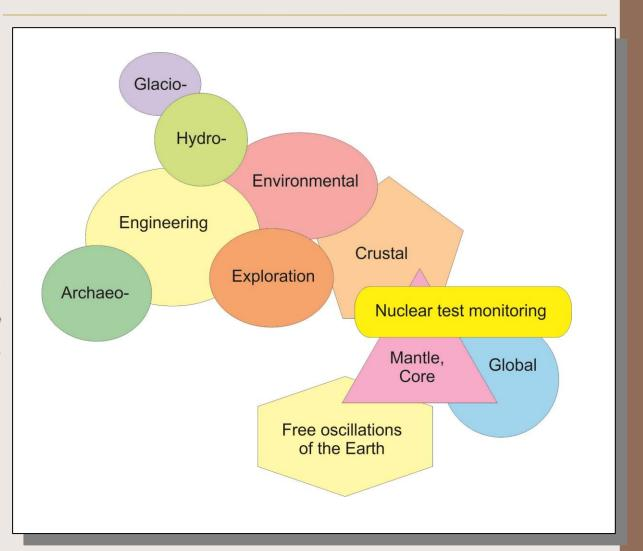
The Digital Era



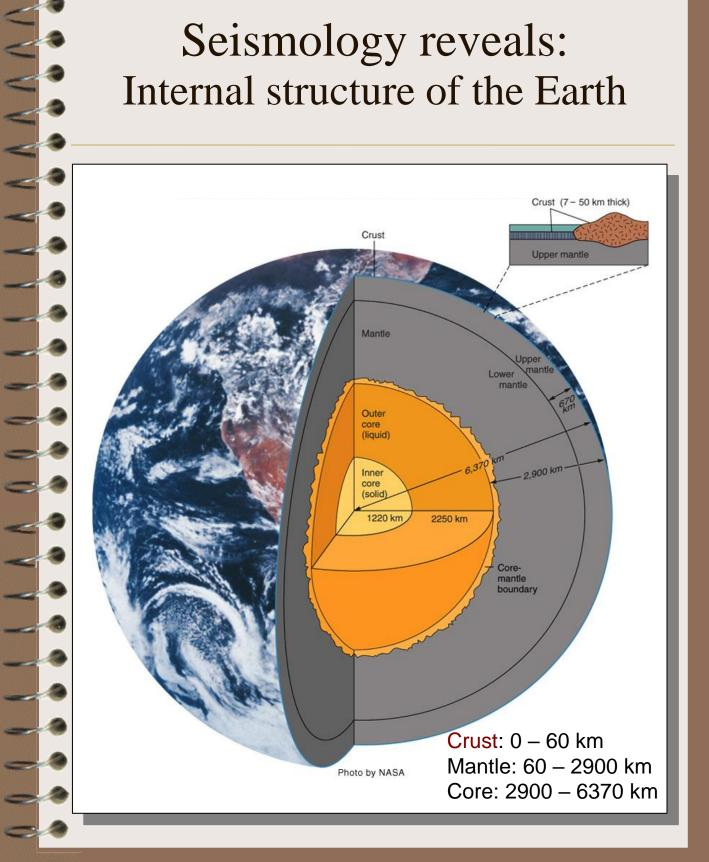
Major advances in Geophysics and Seismology

- 1960-1980's: Regional Nuclear-Explosion seismology (U.S.S.R.);
- 1970's-90's: Continent-scale controlled-source seismic profiling
 - COCORP (USA)
 - Lithoprobe (Canada)
 - DEKORP (Germany)
- 1970's: Lunar seismology (Luna, Apollo);
- 1970-80's: Environmental and Engineering, Archeological, and Mine Geophysics;
- 2000's-present: Continent-scale migrating passive arrays (USArray, Polaris in Canada).

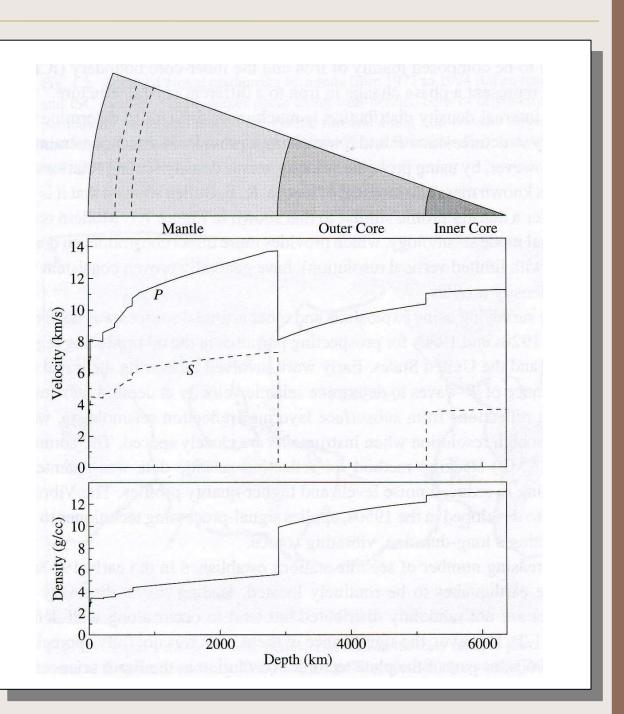
Seismology Applications and sub-disciplines



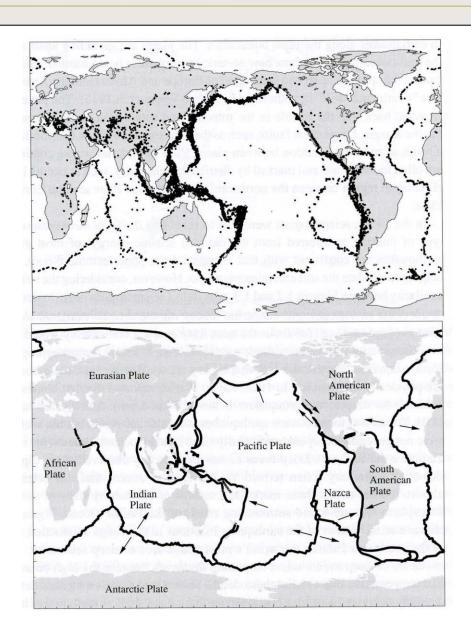
Seismology reveals: Internal structure of the Earth



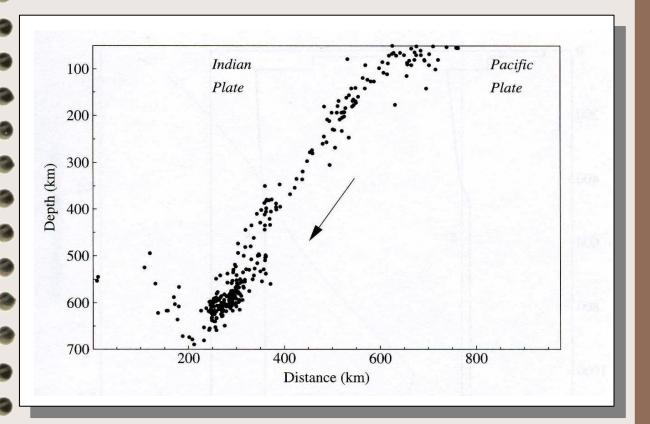
Seismology reveals: physical properties



Seismology reveals: Tectonic plates



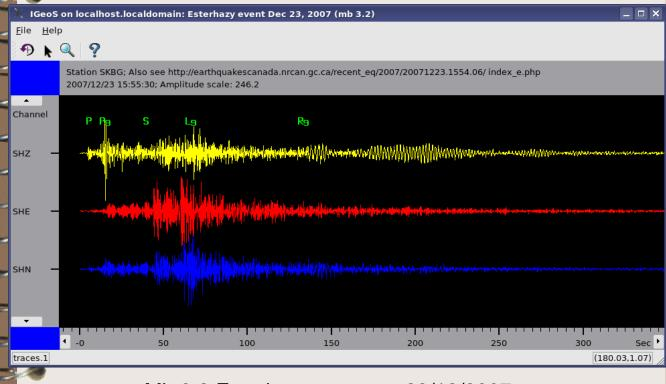
Seismology reveals: Plate subduction



Tonga subduction zone (~18 years of seismological observations shown here!)

GEOL 335.3

Seismic Monitoring of earthquakes

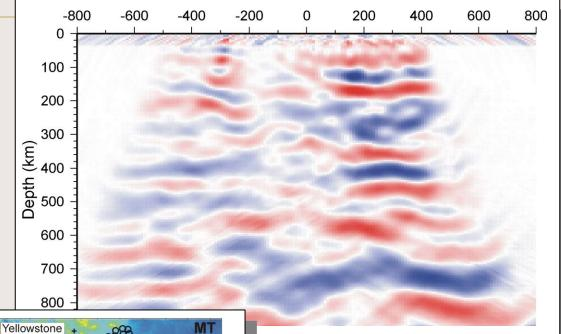


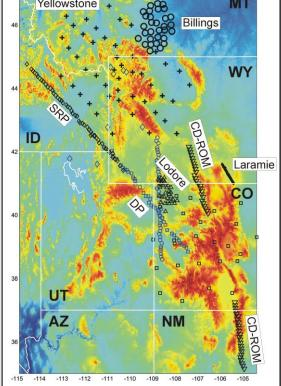
Mb 3.2 Esterhazy event on 23/12/2007 near Rocanville PCS mine

Based on a combination of:

- Instrumentation design and maintenance
- Observation
- Understanding the physics
- Interpretation
- Hazard mitigation

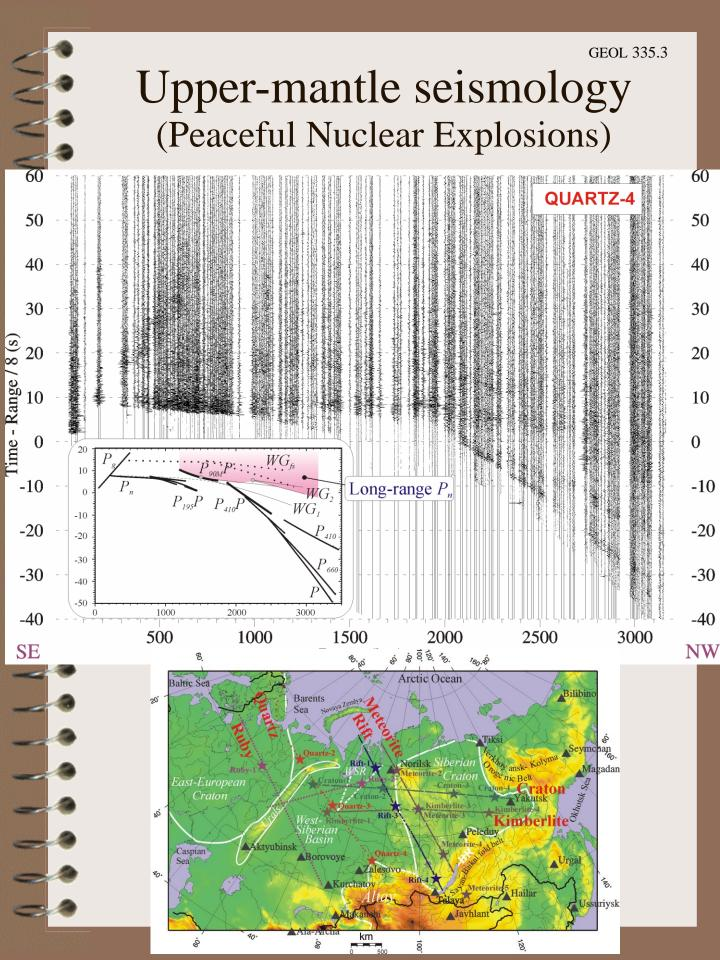
TeleSeismic Models (from earthquake records)





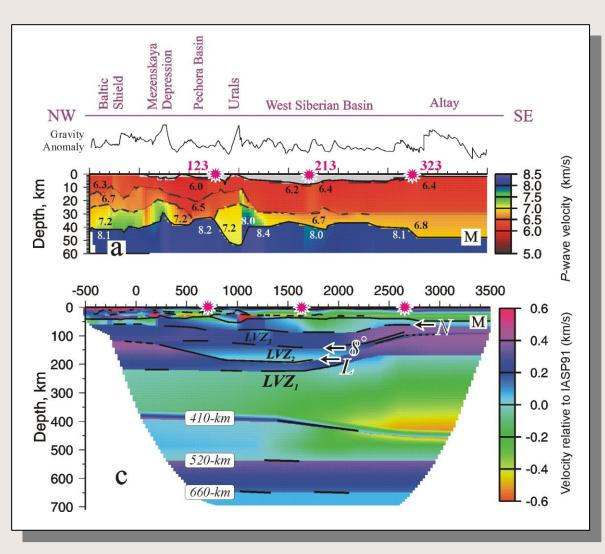
- Colors here represent velocity variations within the Earth's mantle;
- P- to S-wave

'Converting' boundaries within the Earth's mantle.

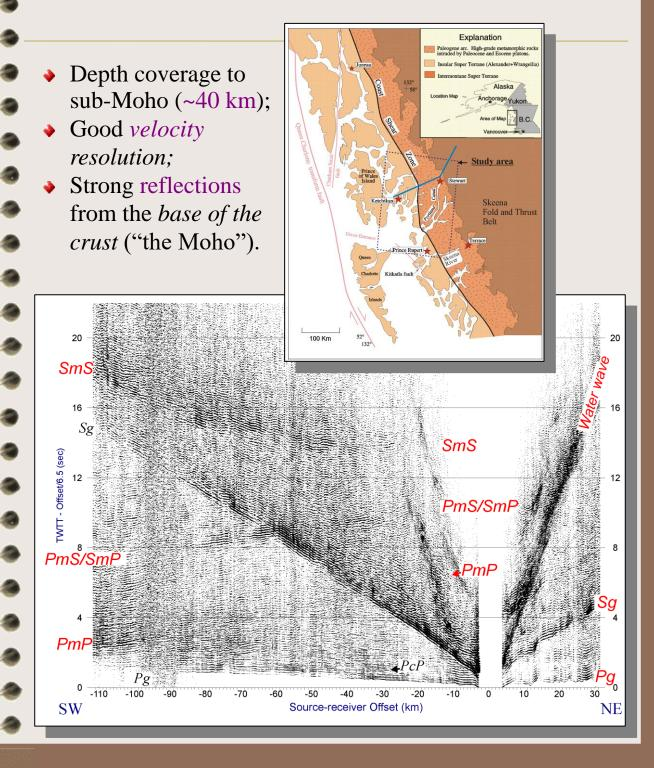


Upper-mantle structure from Peaceful Nuclear Explosions

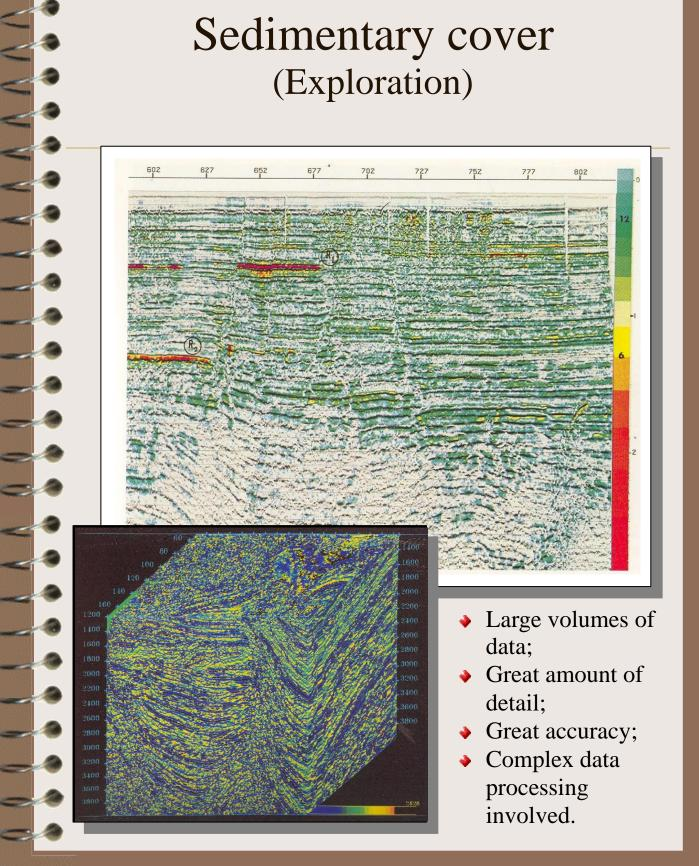
- Velocity variations;
- Reflecting boundaries;
- Attenuating zones (partial melts?) within the mantle.
- Scattering regions (?).



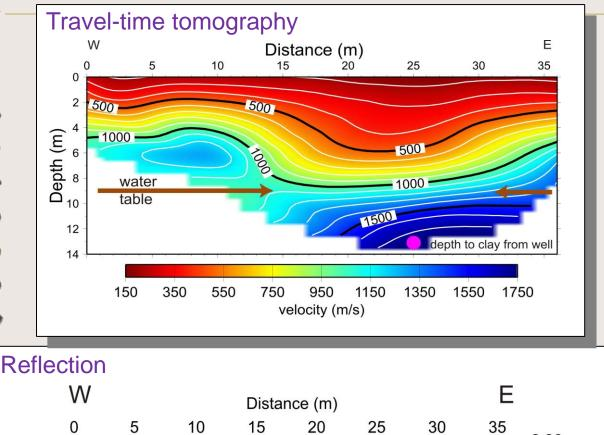
Deep crustal structure (Reflection/Refraction seismic studies)

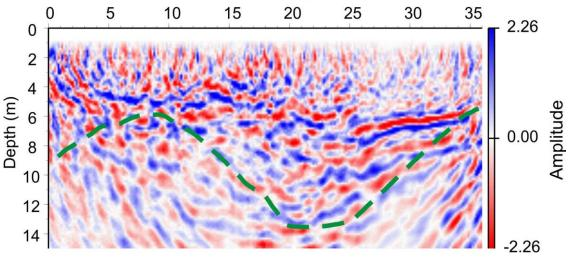


Sedimentary cover (Exploration)



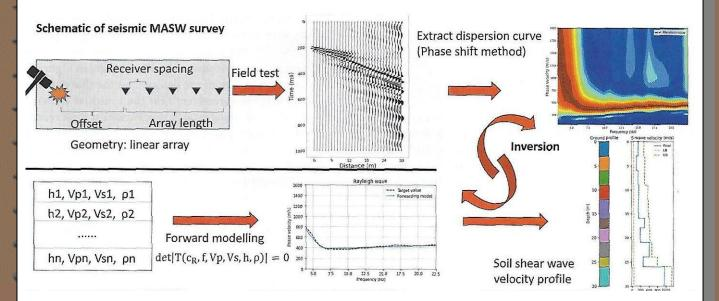
Shallow seismology






Shallow seismology

Multichannel Analysis of Surface Waves (MASW)



(From Niu et al, (2022) The Leading Edge, 41 (5))



Major Organizations and Journals

- International Union of Geodesy and Geophysics (IUGG).
- International Association of Seismology and Physics of the Earth's Interior (IASPEI)
 - Mainly global (earthquake) seismology.
- Incorporated Research Institutions for Seismology (IRIS) a U.S. University consortium
 - Collection, archiving, and dissemination of worldwide earthquake data
 - We are a foreign affiliate member
- Seismological Society of America
 - "Bulletin of the Seismological Society of America".
- Canadian Geophysical Union (CGU).
- Canadian Society of Exploration Geophysicists (CSEG)
 - "'Canadian Journal of Exploration Geophysics", "Recorder".
- American Geophysical Union (AGU)
 - "Journal of Geophysical Research, "Reviews of Geophysics".
- Society of Exploration Geophysicists (SEG)
 - 'Geophysics', 'The Leading Edge'.
 - European Association of Exploration Geophysicists (EAGE)
 - "Geophysical Prospecting", "First Break"